Land off Blacksmiths Close Babraham Chaeological aluation Report **Evaluation Repor**





February 2013

Client: Hill Partnerships Ltd.

OA East Report No: 1442 OASIS No: oxfordar3-143898

NGR: TL 5152 5045



Land off Blacksmiths Close, Babraham

Archaeological Evaluation

By Louise Bush BA MA PIfA

With contributions from Chris Faine Msc AlfA

Editor: Richard Mortimer MIfA

Illustrator: David Brown BA

Report Date: February 2013

© Oxford Archaeology East Page 1 of 18 Report Number 1442



Report Number: 1442

Site Name: Land off Blacksmiths Close, Babraham

HER Event No: ECB 3915

Date of Works: 13-14 February 2013

Client Name: Hill Partnerships Ltd.

Client Ref: -

Planning Ref: S/0474/11

Grid Ref: TL 5152 5045

Site Code: BABBSC12

Finance Code: BABBSC12

Receiving Body: CCC Stores, Landbeach

Accession No: -

Prepared by: Louise Bush
Position: Project Officer
Date: February 2013

Checked by: Richard Mortimer

Position: Senior Project Manager

Date: February 2013

Signed:

hardMedin

Disclaimer

This document has been prepared for the titled project or named part thereof and should not be relied upon or used for any other project without an independent check being carried out as to its suitability and prior written authority of Oxford Archaeology being obtained. Oxford Archaeology accepts no responsibility or liability for the consequences of this document being used for a purpose other than the purposes for which it was commissioned. Any person/party using or relying on the document for such other purposes agrees and will by such use or reliance be taken to confirm their agreement to indemnify Oxford Archaeology for all loss or damage resulting therefrom. Oxford Archaeology accepts no responsibility or liability for this document to any party other than the person/party by whom it was commissioned.

Oxford Archaeology East,

15 Trafalgar Way, Bar Hill, Cambridge, CB23 8SQ

t: 01223 850500

e: oaeast@thehumanjourney.net w: http://oxfordarchaeology.com/

© Oxford Archaeology East 2011 Oxford Archaeology Limited is a Registered Charity No: 285627



Table of Contents

S	ummary		. 5
1	Introduc	tion	.7
	1.1	Location and scope of work	.7
	1.2	Geology and topography	.7
	1.3	Archaeological background	.7
	1.4	Acknowledgements	.7
2	Aims and	d Methodology	.8
	2.1	Aims	.8
	2.2	Methodology	.8
3	Results		. 9
	3.1	Introduction	.9
	3.2	Trench 1	.9
	3.3	Trench 2	.9
	3.4	Trench 3	.9
	3.5	Trench 4	10
	3.6	Trench 5	10
	3.7	Trench 6	10
	3.8	Trench 7	10
	3.9	Trench 8	10
	3.10	Trench 9	10
	3.11	Finds Summary	10
4	Discussi	on and Conclusions	12
Α	ppendix A	A. Trench Descriptions and Context Inventory	13
Α	ppendix E	3. References	16
Α	ppendix (C. OASIS Report Form	17



List of Figures

Fig. 1 Site location map Fig. 2 All trenches plan

Fig. 3 Plan of Trench 3, with insert showing sections 1 and 2

List of Plates

Plate 1 Trench 3 extension (looking west-southwest)

Plate 2 Ditch **102** (looking south-east)

Plate 3 Trench 3 (looking north-west)

Plate 4 Gully **100** (looking north-east)

Plate 5 Trench 8 (looking south-east)

Plate 6 Small Find 1

© Oxford Archaeology East Page 4 of 18 Report Number 1442



Summary

Between the 13th and 14th February 2013 Oxford Archaeology East carried out an archaeological evaluation on land off Blacksmith's Close, Babraham (TL 5152 5045). Work was carried out ahead of the construction of eleven affordable dwellings, together with the construction of a new access road, provision of open space and landscaping.

The trial trenching revealed only low level archaeological remains, the principal feature being a set of small ditches and gullies forming a field boundary (Trench 3). Seven of the nine trenches were devoid of features. Trench 7 contained a single gully, whilst Trench 3 was seen to contain two ditches and three gullies (on three separate alignments).

All features on site were extremely shallow, this was not however the result of modern ploughing. The subsoil/medieval ploughsoil across the site varied greatly in depth from 0.17m (in Trench 5) to 1.1m at its deepest (in Trench 8).

Just four finds were recovered from the site; three residual struck flints (of Neolithic date) were recovered from topsoil/subsoil and part of a copper alloy brooch dating to the 1st century AD was retrieved from the fill of ditch 102.

© Oxford Archaeology East Page 5 of 18 Report Number 1442





1 Introduction

1.1 Location and scope of work

- 1.1.1 An archaeological evaluation was conducted on land behind Blacksmith's Close, Babraham, Cambridgeshire (551563 250468) (Fig.1).
- 1.1.2 This archaeological evaluation was undertaken in accordance with a Brief issued by Dan McConnell of Cambridgeshire County Council (CCC; Planning Application S/0474/11), supplemented by a Specification prepared by OA East (Mortimer 2012).
- 1.1.3 The work was designed to assist in defining the character and extent of any archaeological remains within the proposed redevelopment area, in accordance with the guidelines set out in *National Planning Policy Framework* (Department for Communities and Local Government March 2012). The results will enable decisions to be made by CCC, on behalf of the Local Planning Authority, with regard to the treatment of any archaeological remains found.
- 1.1.4 The site archive is currently held by OA East and will be deposited with the appropriate county stores in due course.

1.2 Geology and topography

1.2.1 The site is located at the eastern edge of the village of Babraham and is situated on flat ground of Holywell Nodular Chalk (BGS 2013) at an average height of around 27m OD. A small dry stream-bed, possibly a post-medieval cutting, borders the site to the east. The site lies on the eastern side of the valley of the River Granta (500m to the west) and *c*. 2km to the west of the *Via Devana* Roman Road.

1.3 Archaeological background

1.3.1 Since 1994, a significant amount of archaeological work has been undertaken within the grounds of the Babraham Institute to the immediate north-west of the proposed development area (see Butler 1994, Robinson 1995, Regan 1995, Hatton 1997, Wills 2004, Swaysland 2005, Armour 2006, Armour *et al.* 2007 and Timberlake *et al.* 2007). Extensive remains of the prehistoric, Romano-British, Saxon and Medieval periods – including *in situ* early Neolithic flint knapping scatters, a large Romano-British cemetery and Saxon *Grubenhäuser* – have been recorded across the area.

1.4 Acknowledgements

1.4.1 The author would like to thank Denis Devane of Hill Partnerships Ltd. for commissioning and funding the work. The project was managed by Richard Mortimer. The site was excavated by the author. Machine excavation and metal detecting was undertaken by Nick Richardson of LOC Plant Hire and Haulage.

© Oxford Archaeology East Page 7 of 18 Report Number 1442



2 AIMS AND METHODOLOGY

2.1 Aims

2.1.1 The objective of this archaeological evaluation was to determine as far as reasonably possible the presence/absence, location, nature, extent, date, quality, condition and significance of any surviving archaeological deposits within the development area.

2.2 Methodology

- 2.2.1 The Brief required that 250m of trenching be excavated across the site, giving a 5% sample of the overall development area.
- 2.2.2 Machine excavation was carried out under constant archaeological supervision with a tracked mechanical excavator using a 2m wide toothless ditching bucket.
- 2.2.3 The site survey was carried out by the author using a Leica 1200 GPS.
- 2.2.4 Spoil, exposed surfaces and features were scanned with a metal detector. All metaldetected and hand-collected finds were retained for inspection, other than those which were obviously modern.
- 2.2.5 All archaeological features and deposits were recorded using OA East's *pro-forma* sheets. Trench locations, plans and sections were recorded at appropriate scales and colour and monochrome photographs were taken of all relevant features and deposits.
- 2.2.6 Site conditions were good under foot, the weather was a mix of cloud and rain and was very cold.

© Oxford Archaeology East Page 8 of 18 Report Number 1442



3 Results

3.1 Introduction

- 3.1.1 The trenches will be discussed below numerically (Fig.2). The topsoil consisted of a dark grey brown clayey silt about 0.25m in thickness and contained a high level of natural flint nodules and fragments. The subsoil, which is likely to be a Medieval plough soil, consisted of mid a brown orange clayey silt.
- 3.1.2 The depth of the subsoil varied greatly across the site. There was no subsoil present in Trench 1 by the High St. The shallowest subsoil was seen in Trench 5 (at the southern end of the development area) and measured 0.17m in thickness. The deepest subsoil was in Trench 8 (on the north-eastern side of the site), measuring 1.1m in thickness. The modern field surface is uneven, with noticeable plateaus and large hollow areas; the differential thickness of the subsoil is caused by its infilling of glacial hollows and undulations within the underlying natural chalk.
- 3.1.3 Full details of context and trench descriptions can be found in Appendix A. Unless otherwise stated, no finds were recovered from feature fills.

3.2 Trench 1

3.2.1 Trench 1 was devoid of archaeological features. A single later Neolithic flint blade (118) was recovered from the topsoil during machining.

3.3 Trench 2

3.3.1 Trench 2 was devoid of archaeology but contained a large post-medieval/modern tree throw.

3.4 Trench 3

- 3.4.1 A number of shallow archaeological features, in the form of ditches and gullies/ruts, was seen across the length of Trench 3 (Fig.3). The trench was extended *c*. 7m to form an 'L' shape, in order to pick up the continuation of these features. The features referred to below as 'gullies' could represent ruts or parts of a planted hedgeline, or indeed gullies see discussion.
- 3.4.2 Ditch **102** (Plates 1 and 2) was 0.85m wide and 0.25m deep with steeply sloping sides and a concave base (Fig. 3, S.1). It was orientated north-west to south-east and was filled by a single mid grey brown clay silt (103). Retrieved from the fill was SF1 part of a copper alloy brooch dating to the 1st Century AD.
- 3.4.3 Ditch **104** was orientated north-west to south-east (Fig.3, S.2). It was 0.92m wide and 0.17m deep with gently sloping sides and a concave base. It was filled by a light yellow grey clay silt (105). No finds were recovered.
- 3.4.4 Ditch **106** was potentially the continuation of ditch **104**. It was 0.75m wide and 0.1m deep with an open bowl shaped profile and ran in a north-east to south-west direction. It was filled with a mid orange brown silty sand (107). No finds were recovered.
- 3.4.5 Gully **108** (Plate 3) was 0.35m wide and 0.05m deep with a shallow bowl profile. It was orientated north-east to south-west. The fill (109) was made up of a mid brown grey silty sand. No finds were recovered.

© Oxford Archaeology East Page 9 of 18 Report Number 1442



- 3.4.6 Gully **110** ran parallel with gully **108**. It was 0.5m wide and 0.06m deep with a bowl shaped profile. It was filled with a mid brown grey silty sand (111). No finds were recovered.
- 3.4.7 Gully **112** was orientated west-northwest to east-southeast and was potentially the continuation of gully **110**. It was 0.5m wide and 0.1m deep and terminated in the trench. It was filled with a mid grey brown silty sand fill (113) which contained a single, probably later Neolithic, flint flake.
- 3.4.8 Gully **114** could be a continuation of gully **108**. It ran parallel with gully **112**, terminating in the trench. It was 0.35m wide and 0.07m deep with a bowl shaped profile. It was filled with a mid grey brown silty sand. No finds were recovered.
- 3.4.9 Gully **116** was different in its morphology to the other features in the trench. It was 0.6m wide and 0.11m deep with a bowl shaped profile. The gully was aligned in north-south direction. The fill consisted of a dark grey silty sand. No finds were recovered.

3.5 Trench 4

3.5.1 No archaeological features were identified in Trench 4.

3.6 Trench 5

3.6.1 No archaeological features were identified in Trench 5.

3.7 Trench 6

3.7.1 No archaeological features were identified in Trench 6 but a sizeable flint core (120) was collected from the topsoil during machining (see Finds Summary).

3.8 Trench 7

3.8.1 A single gully **100**, running in an east-west direction was recorded in Trench 7 (Plate 4). It was 0.38m wide and 0.06m deep with a bowl-shaped profile. It was filled with a mid orange brown silty sand (101). No finds were recovered.

3.9 Trench 8

3.9.1 No archaeological features were identified in Trench 8 (Plate 6).

3.10 Trench 9

3.10.1 No archaeological features were identified in Trench 9. However an area of post-medieval tree rooting was seen across the north-eastern end of the trench.

3.11 Finds Summary

Struck flint (Barry Bishop pers. comm)

3.11.1 Only three struck flints were recovered during the archaeological works, despite a search of all the spoilheaps. All three came from unstratified topsoil deposits. Two of the flints are small, broken, later Neolithic flakes, the third (120) is a core of 'Levallois'-type, but also probably of Later Neolithic date. The core has clearly failed and has possibly then been deliberately broken.

© Oxford Archaeology East Page 10 of 18 Report Number 1442



Metal find (Chris Faine)

3.11.2 A single copper alloy brooch was recovered from ditch **102** (Plate 6). The brooch is of the "Langton Down" type (*c*. 10-40 AD). Bent midway up the body with catch-plate and pin largely missing.

© Oxford Archaeology East Page 11 of 18 Report Number 1442



4 DISCUSSION AND CONCLUSIONS

- 4.1.1 The features seen during the archaeological works at Blacksmith's Close show limited evidence for activity pre-dating the Medieval period. The site is clearly well outside the main area of activity and occupation around the Babraham Institute to the north-west.
- 4.1.2 Ditches **102** and **106** probably represent a Roman field boundary. Either they were originally very slight features or they have been heavily truncated by Medieval ploughing; they were clearly sealed by a depth of Medieval ploughsoil. The brooch recovered from the fill of **102** is likely to be a chance loss as no other material was present within the area to suggest middening during this period. There was no pottery, of any date, recovered anywhere on site, and there is unlikely to be any Roman or other occupation on or in the immediate vicinity of the site.
- 4.1.3 The narrow, shallow, parallel gullies are a little more ambiguous. Their alignment is somewhat non-uniform in plan, but they run broadly parallel with the Roman field boundary, and thus are probably associated with it. If the area has not been particularly heavily truncated they could represent the remnants of a dug and planted hedge line or perhaps the ruts of a trackway running along side the boundary ditch. If the area has been heavily truncated then they may be the bases of further ditch cuts along this line.
- 4.1.4 The very slight background scatter of struck flint across the site shows that natural flint was readily available in the surrounding environs and that limited prehistoric activity was taking place close to or on the site.
- 4.1.5 Overall, the evidence collected during the archaeological works reveals only a very small insight into the occupation of Babraham during the prehistoric or Roman periods.

© Oxford Archaeology East Page 12 of 18 Report Number 1442



APPENDIX A. TRENCH DESCRIPTIONS AND CONTEXT INVENTORY

Trench 1							
General de	escription	1			Orientation		NW-SE
			Avg. depth	0.3			
Trench dev chalky grav		naeology.	Width (m)	2			
Charky grav	/Ci.				Length (m)		25
Contexts							
context no	type	Width (m)	Depth (m)	comment	finds date		
118	-	-	-	Topsoil find	Flint Neolithic		
Trench 2							
General de	escription	1			Orientation		NNE-SSW
					Avg. depth	(m)	0.8
				ned p/m tree throw. atural of chalky gravel.	Width (m)		2
J01131313 U	Jon and S	Jabaan ave	onymig a m	atarai or oriality graver.	Length (m)		20
Contexts					•		•
context no	type	Width (m)	Depth (m)	comment	finds	da	ate
-	-	-	-	-	-		-
Trench 3							
General de	escription	1			Orientation		NW-SE
_					Avg. depth	(m)	0.7
Trench con							0.7
				gullies. Consists of soil and rel.	Width (m)		2
subsoil ove					Width (m) Length (m)		
							2
subsoil ove						da	2
Subsoil ove Contexts context no	erlying a na	width	Depth	el.	Length (m)	da	2 25
Contexts context no	type	Width (m)	Depth	comment	Length (m)		2 25
Subsoil ove	type Cut	Width (m)	Depth (m)	comment Ditch	Length (m)		2 25 ate
Contexts context no 102 103	type Cut Fill	Width (m)	Depth (m) 0.25 0.25	comment Ditch Ditch	finds - CuA	Roi	2 25 ate
Contexts context no 102 103 104	type Cut Fill Cut	Width (m)	Depth (m) 0.25 0.25 0.17	comment Ditch Ditch	finds - CuA	Roi	2 25 ate - man -
Contexts context no 102 103 104 105	type Cut Fill Cut Fill	Width (m) 0.85	Depth (m) 0.25 0.25 0.17 0.17	comment Ditch Ditch Ditch Ditch	finds - CuA -	Roi	2 25 ate - man
Contexts context no 102 103 104 105 106	type Cut Fill Cut Fill Cut	Width (m) 0.85	Depth (m) 0.25 0.25 0.17 0.17	comment Ditch Ditch Ditch Ditch Ditch Ditch	finds - CuA	Roi	2 25 ate - man
Contexts context no 102 103 104 105 106 107	type Cut Fill Cut Fill Cut Fill	Width (m) 0.85 0.92 0.75	Depth (m) 0.25 0.25 0.17 0.17 0.1	comment Ditch Ditch Ditch Ditch Ditch Ditch Ditch Ditch	finds - CuA	Roi	2 25 ate - man
Contexts context no 102 103 104 105 106 107 108	type Cut Fill Cut Fill Cut Fill Cut Fill Cut	Width (m) 0.85 0.92 0.75	Depth (m) 0.25 0.25 0.17 0.1 0.1 0.05	comment Ditch Ditch Ditch Ditch Ditch Ditch Ditch Comment	Finds - CuA	Roi	2 25 ate - man
Contexts context no 102 103 104 105 106 107 108 109	type Cut Fill Cut Fill Cut Fill Cut Fill Cut Fill Cut Fill	Width (m) 0.85 0.92 0.75 0.35	Depth (m) 0.25 0.25 0.17 0.17 0.1 0.05 0.05	comment Ditch Ditch Ditch Ditch Ditch Comment Ditch Ditch Ditch Ditch Ditch Ditch Ditch Ditch Gully Gully	Finds - CuA	Roi	2 25 ate - man
Contexts context no 102 103 104 105 106 107 108 109 110	type Cut Fill Cut Fill Cut Fill Cut Fill Cut Fill Cut Fill Cut Cut	Width (m) 0.85 0.92 0.75 0.35	Depth (m) 0.25 0.25 0.17 0.17 0.1 0.05 0.05 0.06	comment Ditch Ditch Ditch Ditch Ditch Ditch Gully Gully Gully	finds - CuA	Roi	2 25 ate - man

© Oxford Archaeology East Page 13 of 18 Report Number 1442



114	Cut	0.35	0.07	Gully	_		_
115	Fill	0.00	0.07	Gully	-		_
116	Cut	0.6	0.11	Gully	_		_
117	Fill	0.0	0.11	Gully			_
Trench 4	· ···		0.11	Camy			
General de	scription				Orientation	<u> </u>	NNE-SSW
Gonorai de	Compaion				Avg. depth		0.96
			of soil and subsoil overlying	Width (m)	(111)	2	
a natural of	chalky gra	avel.		Length (m)		25	
Contexts					Length (m)		20
context		Width	Depth				
no	type	(m)	(m)	comment	finds	da	ate
-	-	-	-	-	-		-
Trench 5			<u>'</u>				
General de	scription				Orientation	1	NW-SE
					Avg. depth	(m)	0.52
Trench dev a natural of			Consists o	of soil and subsoil overlying	Width (m)		2
a natural of	Criaiky gre	2VC1.			Length (m)		50
Contexts							
context no	type	Width (m)	Depth (m)	comment	finds	da	ate
-	-	-	-	-	-		-
Trench 6							
General de	scription				Orientation	1	NE-SW
					Avg. depth (m)		0.55
Trench dev	oid of arch	iaeology, (Width (m)				
THE CHAPTER OF	chalky ar			n con and cascon everying	Width (m)		2
a natural of	chalky gra			r con and cascon everying	Width (m) Length (m)		25
Contexts	chalky gra			or con and cascon everying	· ,		
	type		Depth (m)	comment	· ,		
Contexts		Width	Depth		Length (m)	da	25
Contexts context no	type	Width (m)	Depth (m)	comment	Length (m)	da	25
Contexts context no 120	type	Width (m)	Depth (m)	comment	Length (m)	da Neo	25
Contexts context no 120 Trench 7	type	Width (m)	Depth (m)	comment	Length (m) finds Flint	da Neo	25 ate
Contexts context no 120 Trench 7 General de	type - scription	Width (m)	Depth (m)	comment	Length (m) finds Flint Orientation	da Neo	25 ate lithic NW-SE
Contexts context no 120 Trench 7 General de	type - scription	Width (m)	Depth (m)	comment Topsoil find	finds Flint Orientation Avg. depth	da Neo (m)	25 ate lithic NW-SE 0.7
Contexts context no 120 Trench 7 General de	type - scription	Width (m)	Depth (m)	comment Topsoil find	finds Flint Orientation Avg. depth Width (m)	da Neo (m)	25 ate lithic NW-SE 0.7
Contexts context no 120 Trench 7 General de Trench con a natural of	type - scription	width (m) - ngle gully avel.	Depth (m) - Consists	comment Topsoil find	finds Flint Orientation Avg. depth Width (m)	Neo	25 ate lithic NW-SE 0.7
Contexts context no 120 Trench 7 General de Trench con a natural of Contexts context	type - escription tained a si	Width (m) - ngle gully avel.	Depth (m) -	comment Topsoil find of soil and subsoil overlying	finds Flint Orientation Avg. depth Width (m) Length (m)	Neo	ate lithic NW-SE 0.7 2 25

© Oxford Archaeology East Page 14 of 18 Report Number 1442



101	Fit	-	0.06	Gully	-		-		
119	-	-	-	Topsoil find	Flint Neolithic				
Trench 8			<u> </u>						
General de	scription		Orientation	NW-SE					
			Avg. depth	(m)	1.4				
Trench devo			Width (m)		2				
a riatarar or	oriality gre	avoi.			Length (m)		25		
Contexts									
context no	type	Width (m)	comment	finds date		ite			
-	-	-	-	-			-		
Trench 9									
General de	scription				Orientation		NE-SW		
Trench deve	oid of arch	naeology h	ut contain	ed p/m tree rooting across	Avg. depth	0.8			
one end. Co				rlying a natural of chalky	Width (m)		2		
gravel.					Length (m)		25		
Contexts									
context	type	Width (m)	comment	finds		ite			
	_	_	_	_	_		_		

© Oxford Archaeology East Page 15 of 18 Report Number 1442



APPENDIX B. REFERENCES

Armour, N. 2006b A report on the trenching evaluation of the Babraham Research Centre Access Roadway, Cambridge Archaeological Unit Report no.725, University of Cambridge, May 2006

Armour, N., Appleby, G. & Timberlake, S. 2007 *The ARES Site, Babraham Research Campus, Cambridgeshire: An Archaeological Excavation,* Cambridge Archaeological Unit Report No. 752, University of Cambridge, January 2007

BGS 2013 http://mapapps.bgs.ac.uk/geologyofbritain/home.html (accessed 18 Feb 2012)

Butler, R. 1994. *Archaeological Investigations at Babraham Hall Institute*. Cambridge Archaeological Unit Report no.99, University of Cambridge, March 1994

Hatton, A. 1997. *Human remains and Medieval pits at Babraham Hall*. CCCAFU Report No. 109, Cambridge

McConnell, D. 2012 Brief for Archaeological Evaluation: Land to rear of Blacksmith's Close, Babraham. Unpublished

Mortimer, R. 2012 Specification for Archaeological Evaluation: Blacksmiths Close, Babraham. Unpublished

Regan, R. 1995 Archaeological investigations at Babraham Hall Institute, Babraham, Cambs. Cambridge Archaeological Unit Report No.155, University of Cambridge, December 1995

Robinson, M. 1995 *Archaeological investigations at Babraham Hall, Babraham, Cambs.* Cambridge Archaeological Unit Report No.123, University of Cambridge, February 1995

Swaysland, C. 2005 An archaeological evaluation at the ARES Project Site MRC, Babraham Institute, Cambs. Cambridge Archaeological Unit Report No.691, University of Cambridge, September 2005

Timberlake, S., Dodwell, N. and Armour, N. 2007 *The Roman Cemetery, The Babraham Institute, Cambridgeshire: An Archaeological Excavation* CAU Report No. 754 University of Cambridge, February 2007

Wills, J. 2004 An archaeological excavation at the Babraham Research Campus, Babraham, Cambs. Cambridge Archaeological Unit Report No.597, University of Cambridge, March 2004

© Oxford Archaeology East Page 16 of 18 Report Number 1442



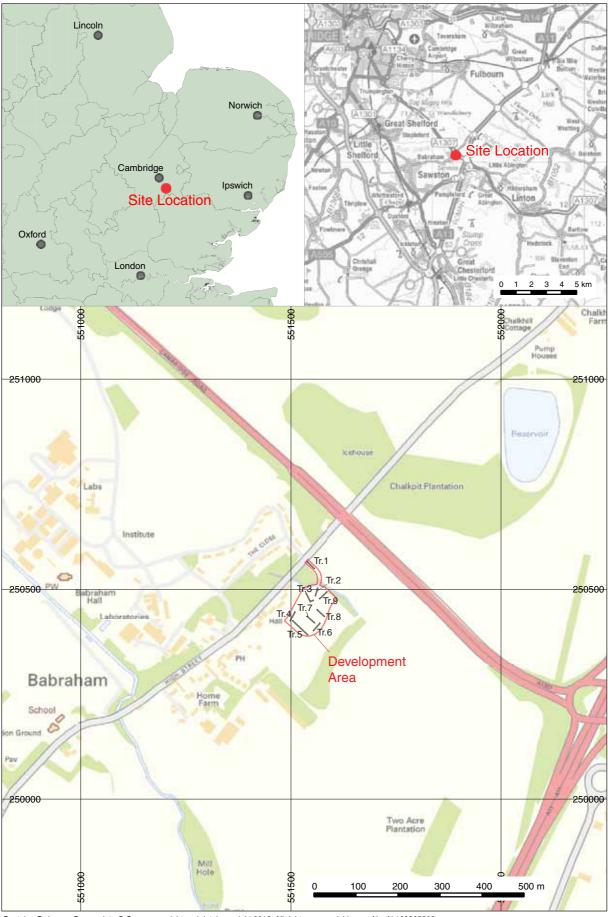
APPENDIX C. OASIS REPORT FORM

All fields are required unless they are not applicable.

Project Details									
OASIS Number									
Project Name									
Project Dates (field	dwork) Start				Finish				
Previous Work (by	OA East)				Future '	Work			
Project Reference	Codes								
Site Code			Plannin	ıg App. N	10.				
HER No.			Related	HER/O	ASIS N	o			
Type of Project/Te Prompt	chniques Used	d							
Development Type									
Please select all	techniques	used:							
Aerial Photography	- interpretation	☐ Grab-Sa	mpling			Ren	note Operated Vehicle Survey		
Aerial Photography	- new	Gravity-0	Core			Sam	nple Trenches		
☐ Annotated Sketch		Laser Scanning				☐ Survey/Recording Of Fabric/Structure			
Augering		☐ Measured Survey				☐ Targeted Trenches			
☐ Dendrochronologica	l Survey	☐ Metal Detectors				☐ Test Pits			
☐ Documentary Searc	h	Phospha	ite Survey			ПТор	☐ Topographic Survey		
Environmental Sam	pling	☐ Photogra	ammetric Su	urvey		☐ Vibro-core			
Fieldwalking		☐ Photogra	aphic Surve	ey		☐ Visu	☐ Visual Inspection (Initial Site Visit)		
Geophysical Survey		Rectified	l Photograp	ohy					
Monument Types/ List feature types using together with their respe	the NMR Monume	nt Type Thesa	urus and sig	gnificant fi			A Object type Thesaurus		
Monument	Period			Object			Period		
Project Location	on						J L		
County				Site Add	ress (in	cluding	postcode if possible)		
District									
Parish									
HER									
Study Area			1	National	Grid Re	eference	•		



Organisation							
Project Brief Or	iginator						
Project Design	Originator						
Project Manager							
Supervisor							
Project Arch	ives						
Physical Archive	e		Digital A	hive		Paper Archi	ve
Archive Conte	nts/Media						
	Physical Contents	Digital Contents	Paper Contents	Digita	al Med	lia	Paper Media
Animal Bones				☐ Data	abase		Aerial Photos
Ceramics				□GIS	;		☐ Context Sheet
Environmental				☐ Geo	physics	3	Correspondence
Glass				☐ Ima	ges		Diary
Human Bones				□ Illus	trations	5	☐ Drawing
Industrial				☐ Mov	ing Ima	age	Manuscript
Leather				☐ Spre	eadshe	ets	□ Мар
Metal				☐ Surv	vey		Matrices
Stratigraphic				☐ Text	t		Microfilm
Survey				□Virtu	ual Rea	lity	☐ Misc.
Textiles	Textiles						Research/Notes
Wood							Photos
Worked Bone							Plans
Worked Stone/Lithi	с 🗌						Report
None							Sections
Other							Survey



Contains Ordnance Survey data © Crown copyright and database right 2013. All rights reserved. License No. Al 100005569

Figure 1: Site Location



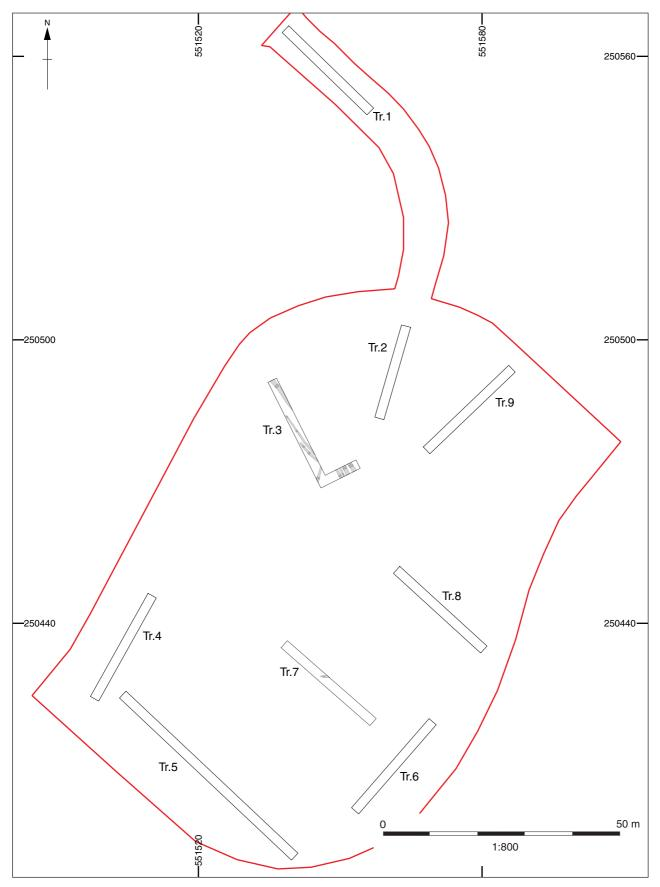


Figure 2: Trench plan



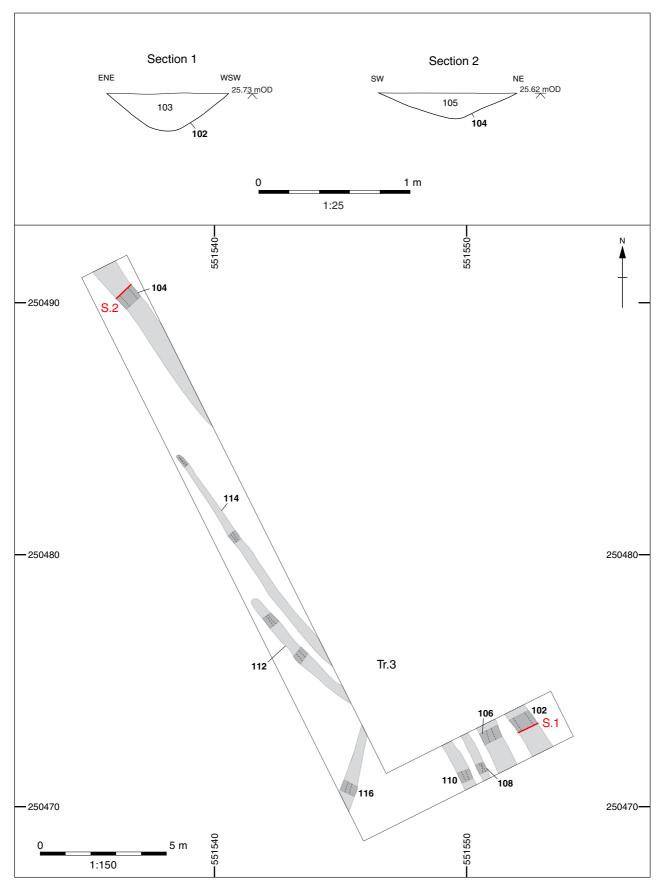


Figure 3: Plan of Trench 3 and sections 1 and 2







Plate 1: Trench 3 extension (looking west-southwest)





Plate 4: Gully 100 (looking north-east)



Plate 3: Trench 3 (looking north-west)





Plate 5:Trench 8 (looking south-east)



Plate 6: Small Find 1



Head Office/Registered Office/ OA South

Janus House Osney Mead Oxford OX20ES

t:+44(0)1865 263800 f:+44 (0)1865 793496 e:info@oxfordarch.co.uk w:http://thehumanjourney.net

OA North

Mill3 MoorLane LancasterLA11GF

t:+44(0)1524 541000 f:+44(0)1524 848606 e:oanorth@thehumanjourney.net w:http://thehumanjourney.net

OA East

15 Trafalgar Way Bar Hill Cambridgeshire CB23 8SQ

t: +44(0)1223 850500

f: +44(0)1223 850599 e: oaeast@thehumanjourney.net w:http://thehumanjourney.net



Director: David Jennings, BA MIFA FSA

Oxford Archaeology Ltdis a Private Limited Company, N^O: 1618597 and a Registered Charity, N^O: 285627