Medieval Remains at Zone K Beaulieu, Chelmsford



Essex

Archaeological Evaluation Report



November 2016

Client: Countryside Zest (Beaulieu Park) LLP

OA East Report No: 1979 OASIS No: oxfordar3-267607

NGR: TL 7222 1045



Medieval Remains at Zone K, Beaulieu, Chelmsford, Essex

Archaeological Evaluation

By Helen Stocks-Morgan BSc ACIfA

With contributions by Rachel Fosberry HND ACIfA, Anthony Haskins Msc, Sarah Percival MA MCIfA, Alexandra Scard, BA, PCIFA and Zoe Ui Choileain MA

Editor: Aileen Connor BA ACIfA

Illustrators: Charlotte Walton BA MPhil

Report Date: November 2016

© Oxford Archaeology East Page 1 of 30 Report Number 1979



Report Number: 1979

Site Name: Zone K, Beaulieu, Chelmsford

HER Event No: SPBP 16

Date of Works: October 2016

Client Name: Countryside Zest (Beaulieu Park) LLP

Client Ref: 15344

Planning Ref: 09/01314/EIA

Grid Ref: TL 7222 1045

Site Code: SP BP 16

Finance Code: XEX BEP 14

Receiving Body: Chelmsford Museum / Stores

Accession No:

Prepared by: Helen Stocks-Morgan

Position: Project Officer Date: 20/11/16

Checked by: Position: Date: Signed:

Disclaimer

This document has been prepared for the titled project or named part thereof and should not be relied upon or used for any other project without an independent check being carried out as to its suitability and prior written authority of Oxford Archaeology being obtained. Oxford Archaeology accepts no responsibility or liability for the consequences of this document being used for a purpose other than the purposes for which it was commissioned. Any person/party using or relying on the document for such other purposes agrees and will by such use or reliance be taken to confirm their agreement to indemnify Oxford Archaeology for all loss or damage resulting therefrom. Oxford Archaeology accepts no responsibility or liability for this document to any party other than the person/party by whom it was commissioned.

Oxford Archaeology East,

15 Trafalgar Way, Bar Hill, Cambridge, CB23 8SQ

t: 01223 850500 f: 01223 850599

e: oaeast@thehumanjourney.net w: http://thehumanjourney.net/oaeast

© Oxford Archaeology East 2011 Oxford Archaeology Limited is a Registered Charity No: 285627



Table of Contents

Sum	ımary		5
1 In	troduc	tion	7
	1.1	Location and scope of work	7
	1.2	Geology and topography	7
	1.3	Archaeological and historical background	7
	1.4	Acknowledgements	13
2 A	ims an	d Methodology	14
	2.1	Aims	14
	2.2	Methodology	14
3 R	esults.		15
	3.1	Introduction	15
	3.2	Trenches in Field 20	15
	3.3	Finds Summary	16
	3.4	Environmental Summary	16
4 D	iscuss	ion and Conclusions	17
	4.1	Introduction	17
	4.2	Recommendations	17
Арр	endix /	A. Trench Descriptions and Context Inventory	18
Арр	endix l	B. Finds Reports	22
	B.1	Flint	22
	B.2	Prehistoric Pottery	22
	B.3	Medieval Pottery	22
Арр	endix (C. Environmental Reports	23
	C.1	Faunal remains	23
	C.2	Shell	23
	C.3	Environmental Samples	24
Арр	endix l	D. Bibliography	26
Арр	endix l	E. OASIS Report Form	29



List of Figures

- Fig. 1 Site location showing archaeological trenches (black) in evaluation area (red)
- Fig. 2 Plan of Area K evaluation trenches
- Fig. 3 Plan and selected sections of medieval features in Trench 561 and Area X

List of Tables

Table B.2.1: Quantity and weight of prehistoric pottery from Zone K

Table B.3.1: Quantity and weight of medieval pottery from Zone K

Table C.1.1: Animal bone according to collection method

Table C.2.1: Overview of quantified oyster shell

Table C.3.1: Environmental samples from Zone K



Summary

An archaeological evaluation, comprising twelve trenches, was carried out within Zone K, Beaulieu, Chelmsford. The fieldwork took place between the 13/08/16 and the 23/09/16.

A undated pit in Trench 559 may be a prehistoric fire pit based on its characteristics. Evidence for early medieval activity was found in the eastern side of the development area, in the form of a ditch which contained a large and unabraded medieval pottery assemblage and other finds indicative of domestic occupation.

A further field system, putatively medieval in date was evident, represented by two ditches on a north-west to south-east alignment.





1 Introduction

1.1 Location and scope of work

- 1.1.1 Outline planning permission for the construction of a new neighbourhood for North-East Chelmsford, known as Beaulieu, has been granted by Chelmsford City Council (ref: 09/01314/EIA). The new neighbourhood, will comprise up to 3,600 new homes and up to 62,300m² of mixed use development including new schools, leisure and community facilities, employment areas, new highways and associated ancillary development, including roundabout access from Essex Regiment Way and a priority junction from White Hart Lane. The development area is located on land to the east of Essex Regiment Way and north of White Hart Lane, Chelmsford.
- 1.1.2 Archaeological investigation is required to assist in defining the character and extent of any archaeological remains within the proposed redevelopment area, in accordance with the guidelines set out in *National Planning Policy Framework* (Department for Communities and Local Government March 2012). The results will enable decisions to be made by ECC, on behalf of the Local Planning Authority, with regard to the treatment of any archaeological remains found.
- 1.1.3 The evaluation detailed in this report is one of a number of archaeological investigations that have and will take place in the wider development area. This report details only the results of a twelve trench evaluation centred at (TL 7222 1045) Zone K. The fieldwork took place between the 13th August and 23rd September 2016 and was undertaken by Oxford Archaeology East (Fig. 1).
- 1.1.4 This archaeological evaluation was undertaken in accordance with the Archaeological Investigation and Mitigation Strategy (URS 2013) prepared for the Beaulieu scheme in consultation with Richard Havis of the Historic Environment Branch, ECC (Planning Application 09/01314/EIA), and supplemented by a Method Statement prepared by OA East.
- 1.1.5 The site archive is currently held by OA East and will be deposited with the appropriate county stores in due course.

1.2 Geology and topography

- 1.2.1 Zone K is located within the proposed Beaulieu development which is approximately 4km to the north-east of Chelmsford (Fig. 1). The development Site encompasses an area of high ground surrounded on three sides by river valleys. To the west and south is the River Chelmer, and to the east is Boreham Brook. North of the Site the ground rises towards the village of Terling. From the southern part of the Site there are views south towards the Chelmer Valley and Danbury Hill.
- 1.2.2 The superficial geology consists of boulder clay of the Lowestoft Till formation underlain by London Clays. To the south of the area lay a mixture of head deposits and sand and gravels (British Geological Survey).

1.3 Archaeological and historical background Neolithic

1.3.1 Essex has some of the earliest surviving evidence of settlement, mainly concentrated to the north-east along the River Crouch at Lawford and Lemarsh (Hedges, 1984). Evidence for possible domestic settlement within the vicinity of Beaulieu was recorded at Court Road, 1km to the north-west, in the form of several pits with Neolithic pottery within their fills (SMR 6142).



Bronze Age

- 1.3.2 Settlement continued to be concentrated along the river valleys of the Chelmer and Crouch, however during the Bronze Age the landscape was enclosed by field systems for the first time, such as those found at Great Wakering (Kemble, 2001). These enclosed field systems would have continued in use through into the early Iron Age. It has been suggested that these Bronze Age field systems form the basis for the modern landscape in the Chelmer Valley (Drury & Rodwell, 1980).
- 1.3.3 Several crop-marks have been recorded by aerial photography to the south of Belstead Hall and interpreted as part of a Bronze Age settlement (SMR 16888), with further domestic dwellings excavated at Springfield Lyons, 2.5km to the south-west. Further occupation sites are attested to by the recovery of artefacts, such as at New Hall School, to the south-east and Pratt's Farm, to the north.

Iron Age

- 1.3.4 The settlement pattern during the Iron Age would have been of nucleated settlements within a larger farming landscape. Evidence of this, within the vicinity of the development area, was seen to the south of Belstead Hall (SMR 17438). This comprised a large enclosure with associated pits and smaller ditches (Drury, 1978).
- 1.3.5 The Later Iron Age witnessed an expansion of settlement onto the heavier clay soils and the continued occupation of the estuaries. These estuarine sites become more complex over time, with higher population density and sustained occupation, such as has been found at Little Waltham (Drury 1980).
- 1.3.6 By the end of the Iron Age sites such as Gosbecks oppida show that portions of the population were highly structured and of high status. These sites would have relied on farming communities scattered around the environs to supply agricultural commodities. (Crummy 1997).

Roman

- 1.3.7 During the Roman period a *mansio* (an imperial post station or inn) was established 5km west of Beaulieu at Moulsham Street. Around this a small market town developed with the surrounding area forming an agricultural hinterland to supply produce to the town.
- 1.3.8 This agricultural landscape would have comprised large farms and villa complexes, such as those at Great Holts Farm and Bulls Farm Lodge. Smaller domestic sites would also have formed part of the landscape. Evidence for these has been recorded during evaluation work at Greater Beaulieu (Pocock 2008). Evidence for pottery making, associated with domestic use was also recorded.

Anglo-Saxon

- 1.3.9 In the immediate post-Roman period, the Roman town at Chelmsford was abandoned and much of the surrounding landscape reverted to rough pasture or woodland (Hunter, 2003). No known remains of Anglo-Saxon date are recorded within the application site although this is more likely to reflect the relatively poor archaeological visibility of Anglo-Saxon settlement sites rather than a lack of activity during the period.
- 1.3.10 Two records dating to the Anglo-Saxon period are held by the EHER; both of which are documentary records for Late Saxon manors, Belestedam (Belstead Hall) is recorded in the Domesday survey of AD 1086 (Reaney, 1035).

Report Number 1979

Medieval



- 1.3.11 The medieval town of Chelmsford was founded at the end of the 12th century, by the Bishop of London, to the north of the earlier Roman settlement at Moulsham. Throughout the medieval period the site was located within the rural hinterland of Chelmsford in a landscape populated by scattered farmsteads and manors.
- 1.3.12 To the south-east lay the manor of New Hall on the site of the current New Hall School. It is first mentioned by name (as 'Nova Aula') in documents dating to AD1301 when the site formed part of the lands owned by the Canons of Waltham Abbey and was used as the summer residence of the Abbott. It was later transferred to the Regular Canons under Henry II (Burgess & Rance, 1988).
- 1.3.13 A deer park surrounding New Hall was created during the medieval period with the manor at its centre (Tuckwell, 2006). Under Henry VII, New Hall was granted to Thomas Boteler, Earl of Ormond, who received a licence to crenellate (fortify) it in AD1481 (E41/420) and who, in all likelihood, rebuilt or remodelled the original medieval hall in the latest architectural style. The new structure came to the attention of Henry VIII who visited New Hall in 1510 and 1515, shortly before Ormond's death. Subsequently, the property passed to Thomas' daughter and thus into the Boleyn family through her husband Sir Thomas Boleyn, from whom Henry VIII acquired the hall in 1516, changing its name to the 'Palace of Beaulieu'. Shortly after 1518 he rebuilt the Ormond's medieval hall on a quadrangular plan with gatehouse in the south range, great hall in the east and chapel in the west ranges. Mary Tudor took residency at New Hall intermittently between 1532 and her ascendancy to the crown in 1553.
- 1.3.14 Evidence for another moated manor is recorded at Belstead. This manor was occupied throughout the medieval period. By 1325 it was called Belestede, in 1354 it was recorded as Belestede Hall and by 1504 it was known as Belested Hall. The name is thought to derive from 'the site of the bell house' (P.H Reaney 1935).
- 1.3.15 Analysis of aerial photographs and geophysical survey identified a number of features which, when investigated by trial trench evaluation, were found to comprise a possible enclosure ditch or moat. A cobbled surface (possibly representing a house platform or yard surface), pit and several more ditches were recorded within the enclosure. Pottery recovered from the features suggests an occupation date of the 12-13th century (ECC FAU 2009). These remains have been interpreted as paddocks and an agricultural processing area associated with the manorial site at Belstead Hall *c.*160m to the northeast of Site 7 within Zone A of the Beaulieu development.

Post-medieval

- 1.3.16 The development of New Hall and its deer park dominated the landscape of the application site and the surrounding area until the park contracted in size and the fields were enclosed for agriculture in the early 18th century. As the deer park was reduced in size the former medieval manors or lodges developed into farms, creating an essentially agricultural landscape.
- 1.3.17 Since the medieval period, New Hall had been set within the largest deer park in Essex; once totalling some 1,500 acres. The EHER records that the enclosed area actually comprised four separate parks surrounding New Hall and its gardens. Within the Great or Old Park located to the north of New Hall. The remaining parks were known as the Red Deer Park located to east of New Hall, the Dukes Park (located further east beyond the study area; EHER 47226) and the New or Little Park situated to the south and west of New Hall within which the application site is located.

Previous Archaeological Investigations



Geophysical Surveys

1.3.18 Geophysical magnetic susceptibility and detailed magnetometer surveys were carried out to evaluate the potential for important archaeological remains that may be buried within the Site. The magnetic susceptibility survey provided a rapid assessment of likely areas for previous settlement and industrial activity. The survey identified six areas of high potential, ten areas of medium potential and seven areas of low potential (Scott Wilson 2008). The magnetic susceptibility survey was followed by a detailed magnetometer survey of c.50% of the Beaulieu scheme. This survey provided a greater level of detail and identified individual features such as pits and ditches, field boundaries, buildings and structures, kilns or hearths and buried iron objects. The detailed magnetometer survey identified ten areas of high archaeological potential; six of medium potential and 19 of low potential (Scott Wilson 2008).

Trial trench Evaluation (2008)

- 1.3.19 A limited programme of targeted trial trench evaluation was undertaken between June and August 2008 to support the Environmental Impact Assessment for the Beaulieu development. The purpose of the trial trenching was to confirm the presence/absence and significance of archaeological remains at eight sites identified by an assessment of the combined results of the desk-based studies and non-intrusive surveys (Scott Wilson 2007).
- 1.3.20 The trial trenching confirmed the presence of archaeological remains dating from the late prehistoric to post-medieval periods. This included a Late Iron Age and Early Romano-British settlement (Site 8); an Iron Age ditch (Site 5); medieval rural settlement possibly indicative of a precursor to Belstead Hall (Site 7); a possible medieval/transitional medieval warrener's lodge associated with the former deer park (Site 10); transitional medieval moated enclosure (Site 11); Tudor fishpond and associated earthwork dam (Site 2); a brick making site comprising two scove or clamp kilns of possible Tudor date (Site 3) and evidence for associated quarrying activity (Site 4).

Beaulieu Minerals trial trench evaluation

1.3.21 A trial trench evaluation was undertaken in September/October 2011 to inform and support the planning application for the Beaulieu Minerals Extraction scheme. The evaluation identified a concentration of archaeological remains to the north-west of New Hall School. These remains appear to represent a rural settlement and possible metalworking activity dating from the Late Bronze Age through to the end of the Roman period. Metal detecting of the plough soil revealed several Early Roman coins and fragments of Early Roman brooches within the main area of activity.

Beaulieu 1st Section 278 highways evaluation and excavations 2013

- 1.3.22 Archaeological trial trench evaluation of the proposed Essex Regiment Way roundabout, White Hart Lane junction and connecting access road identified four locations of significant archaeological remains (Stocks-Morgan, 2013).
- 1.3.23 Site 5, located within the footprint of the proposed Essex Regiments Way roundabout, identified part of a Middle Iron Age settlement comprising a single roundhouse, surviving only as the remains of an eaves-drip gully. Several small pits and postholes were identified outside the roundhouse and were likely to be associated with domestic activity contemporary with the building. This settlement was surrounded by a large oval enclosure.



- 1.3.24 In Area A1 a single east to west aligned field boundary ditch of possibly Late Iron Age date attests to a wider agricultural landscape of field systems. A second, probably medieval, ditch was encountered on a north-west to south-east alignment (Stocks-Morgan, 2013a).
- 1.3.25 In Zone D of the development Site 11 and Area D1 identified evidence of two High medieval house platforms and their surrounding enclosures. Thought to be a medieval settlement associated with Belstead Manor estate (Stocks-Morgan, 2013b).
 - Beaulieu Zone A Housing Evaluation and Excavations, 2014
- 1.3.26 Trial trench evaluation and subsequent open area excavation within the Zone A housing area to the south of Belstead Hall Farm revealed remains dating from the Middle Bronze Age to the post-medieval period (Stocks-Morgan 2014a),
- 1.3.27 A Middle Bronze Age boundary ditch, aligned north-east to south-west, evidence for Early Iron Age open settlement comprising ten pits containing a large assemblage of pottery and fired clay, and a medieval, possible retting pit and enclosures were also recorded at Site 7. Sparse domestic activity is suggested by Late Iron Age pits that were revealed in Areas A3 and A4 along the side of a brook to the south of Zone A. In contrast Area A2 revealed the presence of a Late Iron Age/Roman enclosure ditch and later medieval ditch.
 - Zone B and E Trench Evaluation, 2014
- 1.3.28 Four areas of significant archaeological remains were identified in Zone B and E (Stocks-Morgan 2014b).
- 1.3.29 Two small open area excavations were undertaken to the west of the area, which encountered Late Bronze Age / Early Iron Age open settlement, comprising five four-poster structures and several pits. A further are to the north of the site encountered a small undated gully.
- 1.3.30 A large open area excavation (Site 8) was undertaken towards the south-eastern corner of the site, which identified occupation spanning a period from the Late Iron Age into the Early Roman period. These settlement remains consisted of an enclosure surrounding a roundhouse and associated occupation features. In the Early Roman period this enclosure was reconfigured and the roundhouse was replaced. This phase of settlement also produced an associated midden deposits and an ancillary roundhouse (Stocks-Morgan, in prep)



Beaulieu Phase 2a Infrastructure mitigation evaluation and excavations 2015

1.3.31 A small open area excavation was carried out ahead of the construction of drainage ponds and swales that form part of the Phase 2a infrastructure works. The archaeology encountered comprised a prehistoric trackway and a Late Iron Age nucleated settlement (Stocks-Morgan, 2016a).

CZ1 / Site 10

1.3.32 A 14th / 15th century pit was encountered with two associated ditches during excavation of Zone G / Site 10. This pit is thought to be a retting pit, based upon its shape and the recovery of pollen/seeds from the waterlogged deposits. A later medieval ditched enclosure was also recorded. Inside the enclosure were the remains of a 16th century house, represented by the remains of two brick built fireplaces, and a possible brick built staircase. Two further brick built ancillary structures were evident, one being a cellar and the second a probable toilet block (Stocks-Morgan, 2016b).

Beaulieu Gas Diversion

- 1.3.33 A total of six trenches were excavated across two separate fields, within the proposed development area.
- 1.3.34 No significant archaeological finds, features or deposits were present in the evaluation trenches (Stocks-Morgan, 2016c).

Beaulieu Primary and Secondary Schools Site

- 1.3.35 A total of sixty-one trenches were excavated within the proposed development area, across three separate fields.
- 1.3.36 Two phases of medieval field boundaries were present within the southern field, one of which was on a north-west to south-east alignment and the second phase aligned on a north to south axis. One further undated ditch was encountered in the northern part of the development area (Stocks-Morgan, 2016d).

Beaulieu Land parcels CZ 1 and CZ 2 amd Zones M and N

- 1.3.37 This evaluation comprised thirty-three trenches across three separate fields, within the proposed development area.
- 1.3.38 A possible prehistoric posthole was recorded to the north of the site and a transitional medieval ditch and two quarry pits were encountered towards the eastern side of the development area. A further undated ditch was present (Stocks-Morgan, 2016e).

Beauileu LS1, CZ5 and the Primary School site (Zone P)

- 1.3.39 A total of forty-five trenches were excavated across two separate fields, within the proposed development area.
- 1.3.40 Evidence of Early Iron Age open settlement was encountered, comprising a fire pit and two small pits. A Middle Iron Age ditch, thought to be part of either a field system or trackway was seen in the eastern field.
- 1.3.41 Transitional medieval remains comprising several brick filled linear features associated with the deer park were recorded in the eastern field. These may be evidence for a deer course. A post-medieval ring ditch was evident in the north-western part of the site along with a field boundary (Stocks-Morgan, 2016f).



Beaulieu CZ 6 and CZ 7

- 1.3.42 Forty-one trenches were excavated across two separate fields, within the proposed development area.
- 1.3.43 This evaluation recorded the remains of early prehistoric dispersed settlement in the form of a fire pit and a rectangular pit which contained frequent charcoal. In the northern part of the development area a putative late medieval settlement comprised four potential wall foundations, possibly belonging to a building, and two ditches thought to be part of an enclosure.
- 1.3.44 Several brick filled linear features in both fields may be evidence for a deer course associated with the deer park (Stocks-Morgan, 2016g).
 - Beaulieu land parcel CZ 7
- 1.3.45 A total of eighteen trenches were excavated in this area. The remains of two linear, brick filled features may be evidence for a deer course. A further three post-medieval field boundaries were found, along with two undated ditches and an undated posthole (Stocks-Morgan, 2016h).

1.4 Acknowledgements

1.4.1 The author would like thank Iain Williamson of AECOM and Countryside Zest (Beaulieu Park) LLP who respectively commissioned and funded the archaeological work. The project was managed by Richard Mortimer and the illustrators were Charlotte Walton. Thanks are also extended to Simon Birnie who supervised the evaluation and to Ed Cole, Jessica Dyson and Paddy Lambert who helped with the fieldwork. The project was monitored by Richard Havis and Alison Bennett of Essex County Council. The machining was undertaken by David Calder of Danbury Plant Hire.

© Oxford Archaeology East Page 13 of 30 Report Number 1979



2 AIMS AND METHODOLOGY

2.1 Aims

2.1.1 The objective of this evaluation was to determine as far as reasonably possible the presence/absence, location, nature, extent, date, quality, condition and significance of any surviving archaeological deposits within the development area.

2.2 Methodology

- 2.2.1 Twelve trenches (Fig. 2) were excavated to evaluate Zone K. All archaeological remains were excavated where appropriate and possible.
- 2.2.2 Machine excavation was carried out with a tracked 15 ton machine fitted with a toothless ditching bucket, under constant archaeological supervision.
- 2.2.3 The site survey was carried out using a Leica GPS fitted with *Smartnet* technology.
- 2.2.4 Spoil, exposed surfaces and features were scanned with a metal detector. All metaldetected and hand-collected finds were retained for inspection, other than those which were obviously modern.
- 2.2.5 All archaeological features and deposits were recorded using OA East's *pro-forma* sheets. Trench locations, plans and sections were recorded at appropriate scales and colour and monochrome photographs were taken of all relevant features and deposits.
- 2.2.6 No bulk samples were taken, as no deposits were considered appropriate for environmental sampling
- 2.2.7 The site conditions were dry and sunny.



3 Results

3.1 Introduction

3.1.1 The trenches are presented below by field and then in numerical order (see Fig. 2 for trench locations).

3.2 Trenches in Field 20

3.2.1 Twelve trenches were excavated within this field. The natural geology was an orange clay. A subsoil layer (4290) approximately 0.2m thick was recorded underlying a 0.35m thick topsoil (4289).

Trench 549

3.2.2 No archaeology was recorded in this trench.

Trench 550

3.2.3 This trench could not be excavated due to modern disturbance.

Trench 551 -556

3.2.4 No archaeology was recorded in these trenches.

Trench 557

3.2.5 In the northern part of the trench lay a north-west to south-east aligned ditch (**7056**) which was 1.1m wide and 0.28m deep. This ditch had concave sides and a concave base, it was filled by a light orangey brown silty clay (7057) that produced no finds.

Trench 558

- 3.2.6 At the eastern end of the trench a sub-circular posthole (**7045**) was 0.6m in diameter and 0.2m deep. This posthole had steep sides and a flattish base, it was filled with a mid greyish brown silty clay (7046) that produced no finds.
- 3.2.7 Three metres to the east lay a north to south aligned ditch (**7047**) which was 2.2m wide and 0.47m deep. It had stepped sides and a concave base. The lower fill of this ditch consisted of a light orangey brown silty clay (7048) which was 0.25m thick. This was overlain by a 0.22m thick light greyish brown silty clay (7049). Neither fill produced any finds.

Trench 559

3.2.8 At the western end of the trench was a sub-circular pit (**7041**) which was 1.3m in diameter and 0.1m deep. This pit had steep sides and a flat base, it was filled with a mid greyish brown silty clay (7042) which contained several burnt unworked flint nodules and frequent charcoal, and the natural was scorched around the footprint of the pit cut.

Trench 560

3.2.9 In the centre of the trench lay a 0.4m wide ditch (**7045**) aligned on a west-north-west/east-south-east alignment. It had steep sides and a flat base and was 0.14m deep. The fill comprised a mid greyish brown silty clay (7046) that produced no finds.



Trench 561

- 3.2.10 Two features were revealed by this trench (Fig. 3), a small pit and a ditch.
- 3.2.11 The pit (7038) was sub-circular in plan, 0.67m in diameter and 0.07m deep with a concave base and filled by a light grey brown silty clay (7039) which contained frequent charcoal and fired clay flecks.
- 3.2.12 A north-east to south-west aligned ditch (**7063**) was located 6m to the south of the pit and was 0.57m wide by 0.24m deep. This ditch had steep sides and concave base, it was filled with a dark greyish brown silty clay (7064) which contained 12 sherds of early medieval pottery, one flint flake, one sherd of Iron Age pottery, 7g of cattle bone and 98g of oyster shell.

3.3 Finds Summary

3.3.1 The total finds assemblage from this evaluation was recovered from the same ditch slot (7063) in Trench 561. This assemblage comprises 12 sherds of medieval pottery, one sherd of prehistoric pottery and one flint flake

3.4 Environmental Summary

3.4.1 A total of 98g of oyster shell and 7g of animal bone was recovered by this evaluation, all of which came from ditch **7063** in Trench 561. Three samples were taken during the evaluation, one of which, from ditch **7063** contained bread and spelt wheat and the other two contained sparse charcoal only.



4 DISCUSSION AND CONCLUSIONS

4.1 Introduction

- 4.1.1 The discussion concentrates on features that are dated and can be grouped. It is presented chronologically to help set the findings into context within their wider landscape setting (see Figs 2 and 3).
- 4.1.2 No archaeological features were present in the seven western trenches of Zone K with sparse evidence of activity in the five easterly trenches.

Early Prehistoric

- 4.1.3 A small undated pit (**7041** in Trench 559) with charcoal rich fill and scorched clay base is characteristic of an early prehistoric fire pit. A swathe of early prehistoric occupation has been recorded throughout the whole Beaulieu development with areas of relatively dense occupation, such as to the south in Zone A (Stocks-Morgan, 2015) and areas with the occasional pit, as seen in Site 9 to the south-east (Stocks-Morgan, 2016). Overall these pits represent a period of seasonal occupation and periodic visits.
- 4.1.4 A single pit of possible prehistoric date found by evaluation trenching could indicate that more could be found nearby. Where prehistoric pits have been found elsewhere across the Beaulieu landscape the presence or absence of pottery within a feature has been a good indicator of whether or not a pit is isolated or part of a group. The lack of pottery in this instance suggests that this pit is likely to be isolated.

Medieval

- 4.1.5 Proximity to medieval settlement is indicated by the presence of a relatively large assemblage of pottery and other finds in a north-east to south-west aligned ditch (7063 in Trench 561). A posthole (7038) adjacent to the ditch may be evidence for a structure which could also be indicative of occupation nearby. On a perpendicular alignment to ditch 7063 was a second undated ditch (7056 in Trench 557) and the two may be evidence for a field system.
- 4.1.6 Excavation to the east of Zone K ahead of the construction of a haulage road (Area X: Stocks-Morgan, 2014) revealed two ditches, a beam slot and two pits dating to the medieval period. If taken together both the previous excavation and this evaluation trench suggests a small area of occupation. The finds assemblage indicates that this is domestic in nature, perhaps associated with crop processing or bread making as as the environmental samples from the ditch contained a large assemblage of bread wheat and oat grains.

Undated

4.1.7 Two ditches that are undated and did not conform to the north-west/south-east alignment of the probable medieval field system were found in Trenches 558 and 560. They had no other characteristics in common, being on different alignments and very different in size and character.

4.2 Recommendations

4.2.1 Recommendations for any future work based upon this report will be agreed in consultation with the ECC HEM.



APPENDIX A. TRENCH DESCRIPTIONS AND CONTEXT INVENTORY

Trench 549	9						
General de	escription	<u> </u>			Orientation	N-S	
					Avg. depth ((m) 0.60	
Trench devoverlying a				of subsoil and topsoil	Width (m)	2	
overlying a	Halurai Oi	orange c	iay.		Length (m)	30	
Contexts					,	1	
context no	type	Width (m)	Depth (m)	comment	finds date		
4290	layer		0.38	subsoil	-	-	
4289	layer		0.3	topsoil	-	-	
Trench 55	0						
General de	escription				Orientation		
					Avg. depth ((m)	
Trench not	excavated	d due to m	odern dis	turbance	Width (m)	2	
					Length (m)	30	
Trench 55	1						
General de	escription	l			Orientation	E-W	
					Avg. depth ((m) 0.4	
Trench devo			Consists	of subsoil and topsoil	Width (m)	2	
overlying a	Halurai Oi	ciay.			Length (m)	30	
Contexts					ı	· · · · · · · · · · · · · · · · · · ·	
context no	type	Width (m)	Depth (m)	comment	finds	date	
4290	layer		0.19	subsoil	-	-	
4289	layer		0.36	topsoil	-	-	
Trench 55	2						
General de	escription	1			Orientation	E-W	
					Avg. depth ((m) 0.45	
			Consists	of subsoil and topsoil	Width (m)	2	
averlying a	Haturai Oi	ciay.			Length (m)	30	
overlying a						I	
Contexts context	type	Width (m)	Depth (m)	comment	finds	date	
Contexts context no	type layer			comment	finds	date -	
Contexts context no 4290 4289			(m)				
Contexts context no 4290	layer		(m) 0.26	subsoil			



					Avg. depth	(m) 0.5		
	void of arc a natural of		Consists	of subsoil and topsoil	Width (m)	2		
overlying c	a natarar o	oldy.			Length (m)	30		
Contexts								
context no	type	Width (m)	Depth (m)	comment	finds	date		
4290	layer		0.24	subsoil	-	-		
4289	layer		026	topsoil	-	-		
Trench 55	4							
General d	escriptior	1			Orientation	NW-SE		
			_		Avg. depth	(m) 0.45		
	void of arc a natural of		Consists	of subsoil and topsoil	Width (m)	2		
overlying c	i natural o	ciay.			Length (m) 30			
Contexts						1		
context no	type	Width (m)	Depth (m)	comment	finds	date		
4290	layer		0.25	subsoil	-	-		
4289	layer		0.26	topsoil	-	-		
Trench 55	5							
General d	escription	1			Orientation	N-S		
					Avg. depth	(m) 0.45		
	void of arc a natural of		Consists	of subsoil and topsoil	Width (m)	2		
overlying a	a Haturai O	Clay.			Length (m)	30		
Contexts					-	,		
context no	type	Width (m)	Depth (m)	comment	finds	date		
4290	layer		0.19	subsoil	-	-		
4289	layer		0.36	topsoil	-	-		
Trench 55	6							
General d	escription	1			Orientation	E-W		
					Avg. depth	(m) 0.46		
	void of arc a natural of		Consists	of subsoil and topsoil	Width (m)	2		
overlying a	a Haturai O	Clay.			Length (m)	30		
Contexts					, , ,	1		
context	type	Width (m)	Depth (m)	comment	finds	date		
110	1.		0.24	subsoil	-	-		
	layer							
no 4290 4289	layer		0.30	topsoil	-	-		
4290	layer		0.30	topsoil	-	-		



- .					Avg. depth	(m)	0.55
Trench con a natural of		e ditch. Co	onsists of	subsoil and topsoil overlying	Width (m)		2
a riatarar oi	olay.				Length (m)		30
Contexts							
context no	type	Width (m)	Depth (m)	comment	finds	da	ate
7056	cut	1.1	0.28	ditch			
7057	fill	1.1	0.28	Fill of ditch			
4290	layer		0.25	subsoil	-		-
4289	layer		0.4	topsoil	-		-
Trench 558	3						
General de	escription	1			Orientation		E-W
			_		Avg. depth	(m)	0.53
Trench con and topsoil				thole. Consists of subsoil	Width (m)		2
and topoul	Overlying	a natural	or day.		Length (m)		30
Contexts					•		•
context no	type	Width (m)	Depth (m)	comment	finds	da	ate
7045	cut	0.6	0.2	posthole	-		=
7046	fill	0.6	0.2	Fill of posthole	-	-	
7047	cut	2.2	0.47	ditch	-	-	
7048	fill	1.64	0.25	Lower fill of ditch	-	-	
7049	fill	2.2	0.22	Upper fill of ditch	-		-
4290	layer		0.22	subsoil	-		-
4289	layer		0.35	topsoil	-		-
Trench 559	•						
General de	escription	1			Orientation		E-W
					Avg. depth	(m)	0.47
Trench con natural of c		e pit. Con	sists of su	bsoil and topsoil overlying a	Width (m)		2
natural of C	лау.				Length (m)		30
Contexts							
context no	type	Width (m)	Depth (m)	comment	finds	da	ate
7041	Cut	1.3	0.1	pit	-		-
7042	fill	1.3	0.1	Fill of pit	-		-
4290	layer		0.23	subsoil	-		-
4289	layer		033	topsoil	-		-
Trench 560)						
General de	escription	1			Orientation		N-S
Trench con	tained on	e ditch. Co	onsists of	subsoil and topsoil overlying	Avg. depth	(m)	0.46



o notural s	of alov				Width (m) Length (m)		2	
a natural o	л сау.						30	
Contexts								
context no	type	Width (m)	Depth (m)	comment	finds	da	ate	
7043	cut	0.4	0.14	ditch	-		_	
7044	fill	0.4	0.14	Fill of ditch	-		-	
4290	layer		0.22	subsoil	-		_	
4289	layer		0.31	topsoil	-	-		
Trench 56	51							
General d	lescription	1		Orientation		N-S		
_					Avg. depth	(m)	0.4	
	ntained on il overlying			thole. Consists of subsoil	Width (m)		2	
and topoo	ovorryg	a natarai	or olay.		Length (m)		30	
Contexts								
context no	type	Width (m)	Depth (m)	comment	finds	da	ate	
7063	cut	0.57	0.24	ditch				
	fill	0.57	0.24	Fill of ditch	Pottery, shell, flint	medieval		
7064	''''	0.0.			orion, init		lieval	
	cut	0.67	0.07	pit	-		lieval	
7038			0.07	pit Fill of pit			lieval - -	
7064 7038 7039 4290	cut	0.67		<u>'</u>	-		lieval - -	



APPENDIX B. FINDS REPORTS

B.1 Flint

By Anthony Haskins

B.1.1 A single non-diagnostic residual secondary flint flake (20g) was recovered from context 7064 the fill of medieval ditch **7063** (Trench 561). The flake is struck from a dark greyish-brown flint with a thin white chalky cortex similar to locally available gravel.

B.2 Prehistoric Pottery

by Sarah Percival

Assemblage

B.2.1 A single rim sherd weighing 7g and made of coarse sandy oxidised fabric with plate-like voids suggesting shell temper may be Late Iron Age. The rim came from context 7064, fill of medieval ditch **7063**, which also contained medieval pottery.

Context	Cut	Feature type	Fabric	Quantity	Weight (g)	Spot Date
7064	7063	ditch	S1: Common plate-like voids (shell) in silty clay	1		Late Iron
			matrix			Age
Total				1	7	

Table B.2.1: Quantity and weight of prehistoric pottery from Zone K

B.3 Medieval Pottery

by Carole Fletcher

Assemblage

B.3.1 A total of 12 sherds of pottery, weighing a total of 0.288kg was recovered during this evaluation, all from a single context in ditch **7063** (Trench 561). Early medieval sandy shelly ware comprise the majority of the assemblage (11 sherds) and are from the same jar. One rim sherd was recovered within this group which was everted, near square with internal thickening. A further sherd of sandy ware was recovered and dated to the early medieval period. All of the pottery was in a good and unabraded condition.

Context	Cut	Feature type	Fabric	Quantity	Weight (g)	Spot Date
7064	7063		12C: slightly shelly sandy ware, one rim sherd with everted, near square with internal thickening	11		11 – 13th century
7064	7063	ditch	Sandy ware	1	1	11 – 13th century
Total				12	288	

Table B.3.1: Quantity and weight of medieval pottery from Zone K



APPENDIX C. ENVIRONMENTAL REPORTS

C.1 Faunal remains

By Zoe Ui Choileain

Introduction

C.1.1 A total weight of 7g of animal bone was recovered from the excavations at Beaulieu Zone K.

Methodology

- C.1.2 All identifiable elements were recorded using a version of the criteria described in Davis (1992). Identification of the assemblage was undertaken with the aid of Schmid (1972) and France (2009) plus use of the OAE reference collection.
- C.1.3 Preservation condition (Erosion) was evaluated using the 0-5 scale simplified version of Brickley and McKinley (2004, 14-15) as follows:
 - 0 (surface morphology clearly visible, fresh appearance),
 - 1 (light and patchy surface erosion),
 - 2 (more extensive surface erosion than grade 1),
 - 3 (most of bone surface affected by some degree of erosion,
 - 4 (all of bone surface affected by erosive action),
 - 5 (heavy erosion across whole surface, completely masking normal surface morphology).

Results

Context	Element	No. of frags	Taxon	Collection method	Erosion	weight
7064	Rib	1	Large mammal	Hand	2	4
7064	Long bone	1	Large mammal	Hand	2	3

Table C.1.1: Results according to collection method (i.e. hand-collection or flotation).

Discussion

C.1.4 This assemblage is too small and fragmented to yield any further information. No further work is required.

C.2 Shell

By Alexandra Scard, BA, PCIFA

Introduction

C.2.1 A total of 0.098kg of Ostrea edulis (oyster) shell was recovered from one context during the evaluation at Zone K of Beaulieu Park, Chelmsford (Table C.2.1). The shell showed no evidence of ornamentation etc., though possible 'shuck' marks and specimens of a good, edible size suggest that this assemblage could be evidence for consumption/diet.



Recovery from the fill of a gully suggests unintentional deposition. The assemblage has been fully quantified and no further work is required.

Context	Cut number	Feature type	Weight (kg)	Left valve (kg and quantity)	Right valve (kg and quantity)	MNI	Average Size (cm)	Comments
7064	7063	Gully	0.098	0.068/5	0.030/5	5	Medium (c.5-7cm)	Shuck marks evident ('u-shaped' marks from opening the oyster). Hole in one valve, taphonomic. Moderate preservation: flakey specimens.

Table C.2.1: Overview of quantified oyster shell

C.3 Environmental Samples

By Rachel Fosberry

Introduction

C.3.1 Three bulk samples were taken from features within the evaluated areas of Zone K, Beaulieu, Essex in order to assess the quality of preservation of plant remains and their potential to provide useful data as part of further archaeological investigations.

Methodology

C.3.2 The total volume (up to 22 litres) of each bulk sample was processed by water flotation (using a modified Siraff three-tank system) for the recovery of charred plant remains, dating evidence and any other artefactual evidence that might be present. The floating component (flot) of the samples was collected in a 0.3mm nylon mesh and the residue was washed through 10mm, 5mm, 2mm and a 0.5mm sieve. Both flot and residues were allowed to air dry. A magnet was dragged through each residue fraction prior to sorting for artefacts. Any artefacts present were noted and reintegrated with the handexcavated finds. The dried flots were subsequently sorted using a binocular microscope at magnifications up to x 60 and a complete list of the recorded remains are presented in Table 1. Nomenclature is according to Zohary and Hopf (2000) for cereals and Stace (1997) for other plants. Carbonized seeds and grains, by the process of burning and burial, become blackened and often distort and fragment leading to difficulty in identification. Plant remains have been identified to species where possible. The identification of cereals has been based on the characteristic morphology of the grains and chaff as described by Jacomet (2006).

Quantification

C.3.1 For the purpose of this initial assessment, items such as chaff have been scanned and recorded qualitatively according to the following categories

Items that cannot be easily quantified such as charcoal have been scored for abundance

+ = rare, ++ = moderate, +++ = abundant

© Oxford Archaeology East Page 24 of 30 Report Number 1979



Results

C.3.2 Preservation is by carbonisation. All of the flots contain modern seeds and rootlets and Samples 850 (fill 7042 of pit **7041**) and 852 (fill 7037 of pit/post hole **7038**) contain sparse flecks of charcoal. Sample 851, fill 7064 of ditch **7063**, produced a moderate assemblage of charred plant remains largely comprised of cereal grains. Bread wheat (*Triticum aestivum* sensu-lato) grains predominate. Ota (*Avena* sp.) grains are frequent but it is not possible to ascertain if these are a cultivated or wild variety as diagnostic chaff elements are absent. A single grain of barley (*Hordeum vulgare*) was also noted. Charred legumes present are probably peas (*Pisum/Lathyrus* sp.) and weed seeds include stinking mayweed (*Anthemis cotula*), bromes (*Bromus* sp.) and docks (*Rumex* sp.)

Trench	Sample No.	Context No.	Cut No.	Feature Type	Sample Size (L)	Flot Volume (ml)	Cereals	Legumes	Weed seeds	Charcoal <2mm	Charcoal > 2mm	Flot comments
559	850	7042	7041	Pit	14	15				+		Sparse charcoal only
561	851	7064	7063	ditch	22	45	####	##	##	+++	+++	Bread wheat, oats, barley, legumes
561	852	7039	7038	Pit/Post hole	15	15				+		Sparse charcoal only

Table C.3.1: Environmental samples from Zone K

Discussion

C.3.1 The only significant plant remains recovered from Zone K are from ditch **7063** which contains bread wheat. This variety of wheat became popular in the Roman period as it produced a better quality of flour for bread than the more common spelt (*T. spelta*) wheat. This assemblage is slightly unusual in that spelt wheat chaff is usually found in cereal-rich samples as it was commonly used as fuel. If further excavations are planned for this area, detailed sampling should be considered as it is possible that there may be bread ovens in the vicinity.



APPENDIX D. BIBLIOGRAPHY

ATTENDIX B. BIBLI	00101	•••
Barclay, A., Knight, D., Booth, P., Evans, J., Brown, D.H., Wood, I.,	2016	A Standard for Pottery Studies in Archaeology, Prehistoric Ceramics Research Group, Study Group for Roman Pottery (Historic England)
Biddulph, E, Compton, J and Martin, T. S.,	2015	The Late Iron Age and Roman Pottery, in M. Atkinson and S.J. Preston Heybridge: A Late Iron Age and Roman Settlement, Excavations at Elms Farm 1993-5, Internet Archaeology 40. http://dx.doi.org/10.11141/ia.40.1.biddulph1
Brickley, M., & McKinley, J., (eds.)	2004	Guidelines to the standard for recording human remains. <i>IFA Paper</i> 7 (Reading: IFA/BABAO)
Brudenell, M	2016	'Pottery ' in Evans, C. Appleby G. and Lucy S. Lives in Land: Mucking Excavations by Margaret and Tom Jones, 1965-1978. CAU Landscape Archives Series: Histories and Fieldwork (No.2/Mucking 6),
Burgess, & Rance (eds)	1988	Boreham – History, Tales and Memories of an Essex Village. (Boreham Histories Project Group)
Crummy, P.,	1997	City of Victory: the story of Colchester - Britain's first Roman town (Colchester: Colchester Archaeological Trust)
Davis, S.J.,	1995	The Archaeology of Animals Routledge
Dobney, K and Reilly, K	1988	A method for recording archaeological animal bones: the use of diagnostic zones <i>Circaea 5 (2)</i> 79-96
Drury, P.J.,	1978	Excavations at Little Waltham, 1970-71, CBA Res. Rep. 26, London
Drury, P. J.,	1980	'The early and middle phases of the Iron Age in Essex', in Buckley, B. G., (eds), <i>The Archaeology of Essex to AD 1500</i> , CBA Research Report 34
Drury, P. J. & Rodwell, W.,	1986	'Settlement in the Later Iron Age and Roman periods', in Buckley, B. G., (eds), <i>The Archaeology of Essex to AD 1500</i> . CBA Research Report 34
Dunning, G. C.,	1961	'Medieval Chimney pots', in Jope, E. M. (Ed.), Studies in Building History: Essays in recognition of the work of B. H. St J. O'Neil (London, Odhams Press), 78-93
English Heritage,	2006	Management of Research Projects, The MoRPHE Managers' Guide
English Heritage,	2008	Management of Research Projects, PPN3: Archaeological Excavation
France D.L.	2009	Human and Non-human Bone Identification. A colour Atlas Taylor and Frances
Germany, M.	2007	Neolithic and Bronze Age Monuments and Middle Iron Age Settlement at Lodge Farm, St Osyth, Essex. East Anglian Archaeology 117. Historic Environment Essex County Council.
Going, C, J.,	1987	The Mansio and other sites in the south-eastern sector of Caesaromagus: the Roman pottery. Chelmsford Archaeological Trust, Report 3.2, CBA Research Report 62
Greig, J. R. A.	1991	The British Isles, pp. 299-334 in Van Zeist, W., Wasylikowa, K. and Behre, KE. (eds), <i>Progress in Old World palaeoethnobotany</i> . Rotterdam/Brookfield: Balkema.
Green, F.J.,	1982	'Problems of Interpreting Differentially Preserved Plant Remains from Excavations of Medieval Urban Sites', <i>Environmental Archaeology in the Urban Context</i> , edited by A.R. Hall and H.K. Kenward (London, 1982), p. 40-4
Heaney, E.,	2001	Lithic Material. In Buckley, D., hedges, J.D. and Brown, N. Excavations at a Neolithic Cursus, Springfield, Essex, 1979-85. <i>Proceedings of the</i>



		Prehistoric Society 67, 135-143
Hedges,	1984	'The Neolithic in Essex', in Buckley, B. G., (eds), The Archaeology of Essex to AD 1500. CBA Research Report 34
Hodder, M.A., and L.H. Barfield (eds.)	199 ⁻	1 Burnt Mounds and Hot Stone Technology. Sandwell Metropolitan Borough Council, West Midlands, Ireland.
House, J.,	2010	 Prehistoric and Roman Remains at Beaulieu Park, Chelmsford. Oxford Arch. East Report No, 1309 (unpublished)
Humphrey, J.	2004	The use of flint in the British Iron Age: results from some recent research. In Walker, E.A., Wenban-Smith, F. and Healy, F. <i>Lithics in Action</i> Oxford: Oxbow, 243-51
Humphrey, J.	2007	Simple tools for tough tasks or tough tools for simple tasks? Analysis and experiment in Iron Age flint utilisation. In C. Haselgrove and R. Pope (eds) <i>The Earlier Iron Age in Britain and the Near Continent</i> Oxford: Oxbow Books 144-159
Hunter, J.,	2003	3 Field systems in Essex. (Essex Society for Archaeology and History, Colchester)
R.T.J. Cappers, R.M Bekker and J.E.A. Jans,	1. 2006	Digital Seed Atlas of the Netherlands Groningen Archaeological Studies 4, Barkhuis Publishing, Eelde, The Netherlands. www.seedatlas.nl
Kemble, J.,	200	1 Prehistoric and Roman Essex (Shroud: Tempus)
Jacomet, S.,	2006	Identification of cereal remains from archaeological sites. (2 nd edition, 2006) IPNA, Universität Basel / Published by the IPAS, Basel University.
Lyons, A.L.,		'The Roman Pottery' in Site 8, Beaulieu, OA East Rpt
May, J.	1996	Dragonby: Report on Excavations at an Iron Age and Romano British settlement in North Lincolnshire. Oxbow. Oxford.
McLaren, A.P.,	2010	Household Production in the Middle Bronze Age of Southern and Eastern England: The Mid Term Car Park (MTCP) assemblage, Stansted Airport, Essex, England. <i>Lithics</i> 31, 130-51.
Mortimer, R.,	2014	Method Statement for Excavation. Oxford Arch. East Tender Ref No, 13149 (unpublished)
Pocock, M.	2008	Archaeological Evaluation at Greater Beaulieu Park, Chelmsford, Essex. Essex County Council Archaeological Field Unit Report No 1905 (unpublished)
Poole, C.,	1984	in Cunliffe, B. Danebury; An Iron Age Hillfort in Hampshire. Vol 2; The excavations 1969-1978: the finds. CBA Research Report No. 52
Prehistoric Ceramic Research Group,	2010	The Study of Later Prehistoric Pottery: General Policies and Guidelines for analysis and Publication. Occasional Paper No1 and No 2. Revised 3rd edition.
Reaney, P.H.,	1933	Place names of Essex. (Cambridge)
Schmid, E.,	1972	Atlas of Animal Bones Elsevier Publishing Company
Seeley, F.,	2004	The Hacheston kiln products' in Blagg, T., Plouviez, J., and Tester, A., Excavations at a large Romano-British settlement at Hacheston, Suffolk in 1973-4, East Anglian Archaeology 106, 176-177
Stace, C.	1997	New Flora of the British Isles. Second edition. Cambridge University Press
Stocks-Morgan, H.	2013	Iron Age and Medieval Remains on land at Phase 1, Beaulieu, Chelmsford. Oxford Arch. East Report No, 1473 (unpublished)
Stocks-Morgan, H.	2013a	Iron Age Remains at Site 5 and Area A1, Phase 1, Beaulieu, Chelmsford.



		Oxford Arch. East Report No, 1541 (unpublished)
Stocks-Morgan, H.	2013b	Medieval Remains at Beaulieu (zone D) Chelmsford. Oxford Arch. East Report No, 1544 (unpublished)
Stocks-Morgan, H.	2014	Early Iron Age and Medieval Remains at Zone A Housing, Beaulieu, Chelmsford. Oxford Arch. East Report No, 1591 (unpublished)
Stocks-Morgan, H.	2016a	Iron Age Remains at Site 9 (Phase 2a ponds and swales), Beaulieu, Chelmsford. Oxford Arch. East Report No, 1796 (unpublished)
Stocks-Morgan, H.	2016b	Multi Period Remains at Zone G (Site 10), Beaulieu, Chelmsford. Oxford Arch. East Report No, 1787 (unpublished)
Stocks-Morgan, H.	2016c	An archaeological evaluation on the Gas diversion route, Beaulieu, Chelmsford. Oxford Arch. East Report No, 1841 (unpublished)
Stocks-Morgan, H.	2016d	Medieval remains in the Primary and Secondary Schools Site, Beaulieu, Chelmsford. Oxford Arch. East Report No, 1842 (unpublished)
Stocks-Morgan, H.	2016e	Late Medieval Remains at land parcels CZ 1 and CZ 2, Beaulieu, Chelmsford. Oxford Arch. East Report No, 1844 (unpublished)
Stocks-Morgan, H.	2016f	Multi-period remains from LS1, CZ5 and the Primary School site (Zone P), Beaulieu, Chelmsford. Oxford Arch. East Report No, 1845 (unpublished)
Stocks-Morgan, H.	2016g	Prehistoric and Early Post-medieval remains within CZ 6 and CZ 7, Beaulieu, Chelmsford. Oxford Arch. East Report No, 1846 (unpublished)
Stocks-Morgan, H.	2016h	Early post-medieval remains in land parcel CZ 7, Beaulieu, Chelmsford. Oxford Arch. East Report No, 1847 (unpublished)
Thompson, I.,	1982	Grog-tempered 'Belgic' Pottery of South-eastern England. BAR British Series 108.
Tomber, R. and Dore, J.,	1998	The National Roman Fabric Reference Collection. A Handbook MOLAS
Tuckwell, T.,	2006	New Hall and its School (Kings Lynn)
Tyers, P.,	1996	Roman Pottery in Britain (London, Batsford)
Tyler, S. & Major, H.	2005	The Early Anglo-Saxon Cemetery and Later Saxon Settlement at Springfield Lyons, Essex. East Anglian Archaeology Report No. 111
URS	2013	Beaulieu Park, Chelmsford, Essex: Archaeological Investigation and Mitigation Strategy. (Unpublished Archaeological Design)
Zohary, D., Hopf, M.	2000	Domestication of Plants in the Old World – The origin and spread of cultivated plants in West Asia, Europe, and the. Nile Valley. 3rd edition. Oxford University Press

Maps consulted

British Geological Survey, 1993 Sheet 241, England and Wales 1:50,000

Websites consulted

http://www.old-maps.co.uk/maps.html. 1897 1:2500 Essex Viewed 22/06/11



APPENDIX E. OASIS REPORT FORM

Project Details								
OASIS Number								
Project Name								
Duningt Dates (field	luvenis) Otent			Finish				
Project Dates (field	ŕ		Finish					
Previous Work (by	OA East)			Future W	ork			
Project Reference	Codes							
Site Code			Planning	g App. No.				
HER No.			Related	HER/OASIS No.				
Type of Project/Te	chniques Use	d						
Prompt								
Development Type								
Places salest all	tochniques	usod:						
Please select all	techniques	useu.						
Aerial Photography -	Grab-Sa			Remote Operated Vehicle Survey				
Aerial Photography -	Gravity-0			Sample Trenches				
Annotated Sketch		Laser Sc	_		Survey/Recording Of Fabric/Structure			
☐ Augering	1.0		d Survey		Targeted Trenches			
☐ Dendrochronologica	-	Metal De			Test Pits			
☐ Documentary Searcl		☐ Phosphate Survey			Topographic Survey			
☐ Environmental Samp	oling	Photogrammetric Survey			☐ Vibro-core			
☐ Fieldwalking ☐ Geophysical Survey			phic Survey Photograpl	-	Visual Inspection (Initial Site Visit)			
Geophysical Survey		Писсинеа	Thotograpi					
Monument Types/	Significant Fir	nds & Their	Periods					
				_	finds using the MDA Object type			
Thesaurus together	with their respective	ve periods. If n	o features/fi	inds were found, pleas	se state "none".			
Monument	Period			Object	Period			
Project Location	on							
				Dita Adalas as Caral				
County				Site Address (including postcode if possible)				
District								
Parish								
HER								
Study Area				National Grid Refe	orongo			
Study Area				valional GNO Kete	erence			
Project Origina	tors							



Organisation								
Project Brief Origi	inator							
Project Design O	riginator							
Project Manager								
Supervisor								
Project Archiv	es .							
Physical Archive			Digital Archive			Paper Archive		
Archive Contents	s/Media							
	Physical Contents	Digital Contents	Paper Contents		Digital Me	dia	Paper Media	
Animal Bones					☐ Database		Aerial Photos	
Ceramics					GIS		☐ Context Sheet	
Environmental					Geophysi	cs	Correspondence	
Glass					☐ Images		Diary	
Human Bones					☐ Illustration	ns	Drawing	
Industrial					☐ Moving In	nage	Manuscript	
Leather					Spreadsh	eets		
Metal					Survey		Matrices	
Stratigraphic					Text		Microfilm	
Survey					☐ Virtual Re	eality	Misc.	
Textiles							Research/Notes	
Wood Worked Bone			H				Photos	
Worked Stone/Lithic							Plans	
None Storie/Little		\exists	\exists				Report	
Other			H				☐ Sections ☐ Survey	
- Cuito.							Survey	
Notes:								

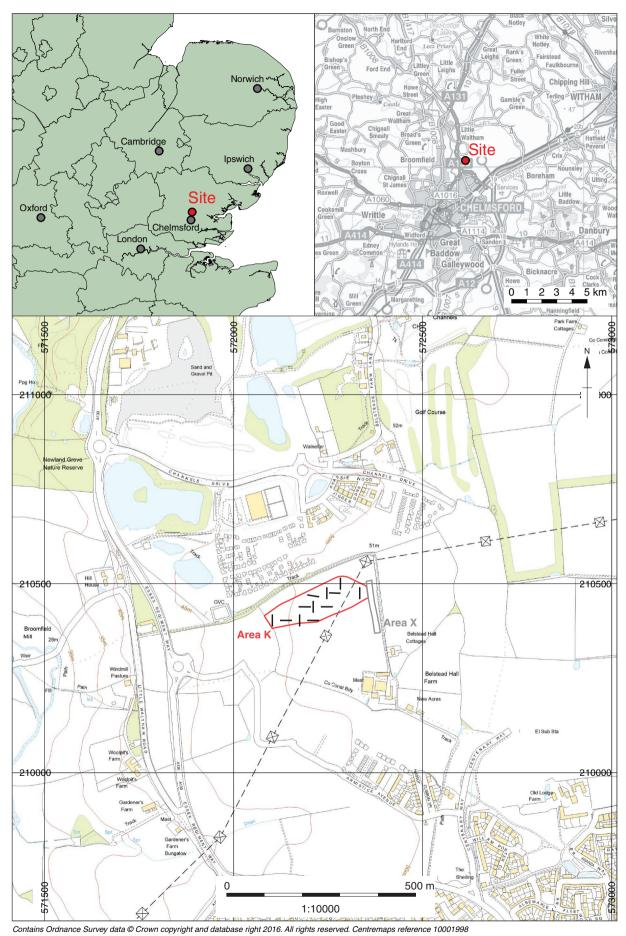
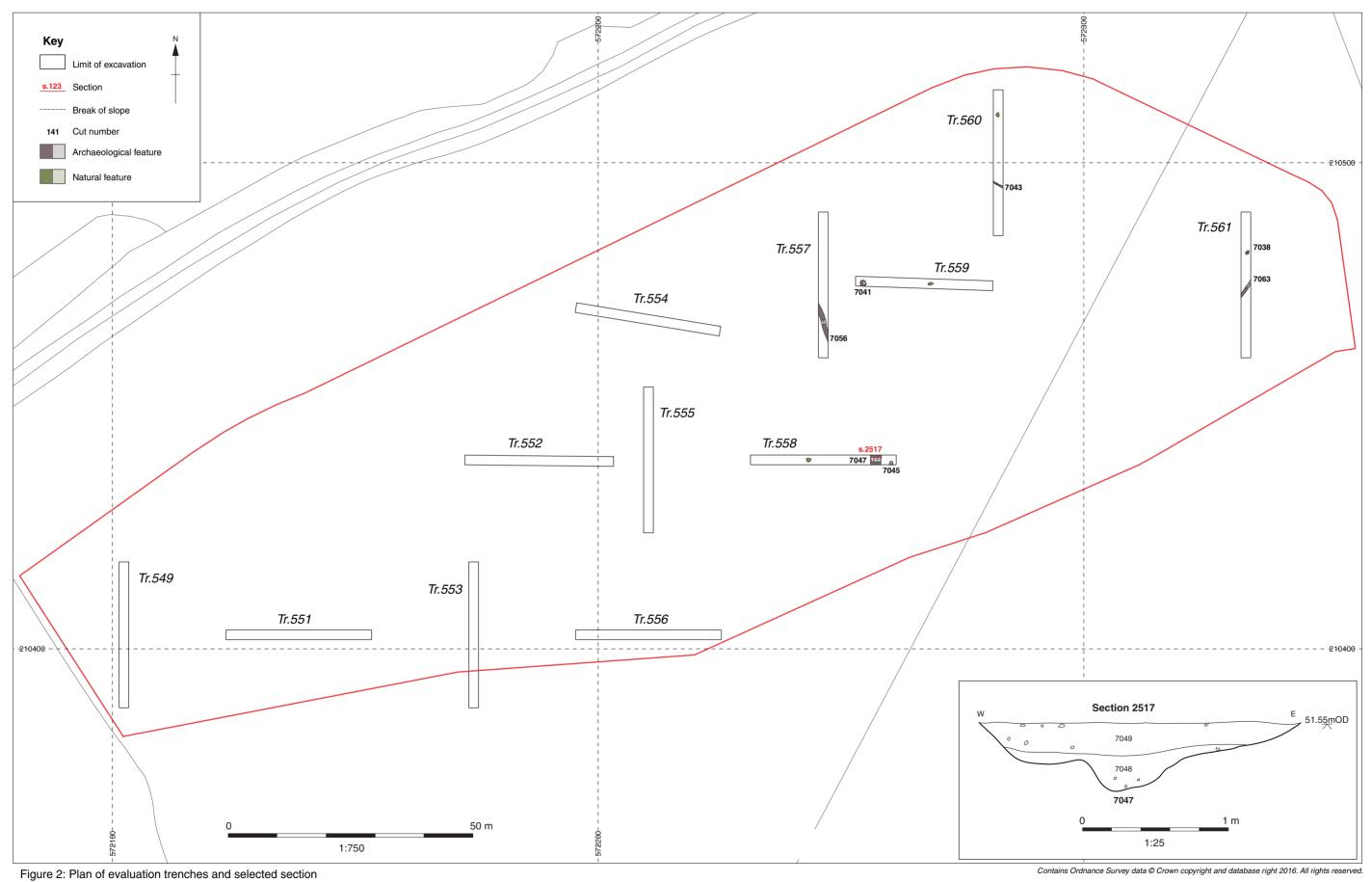


Figure 1: Site location showing archaeological trenches (black) in evaluation area (red)



© Oxford Archaeology East



Report Number 1979

Report Number 1979

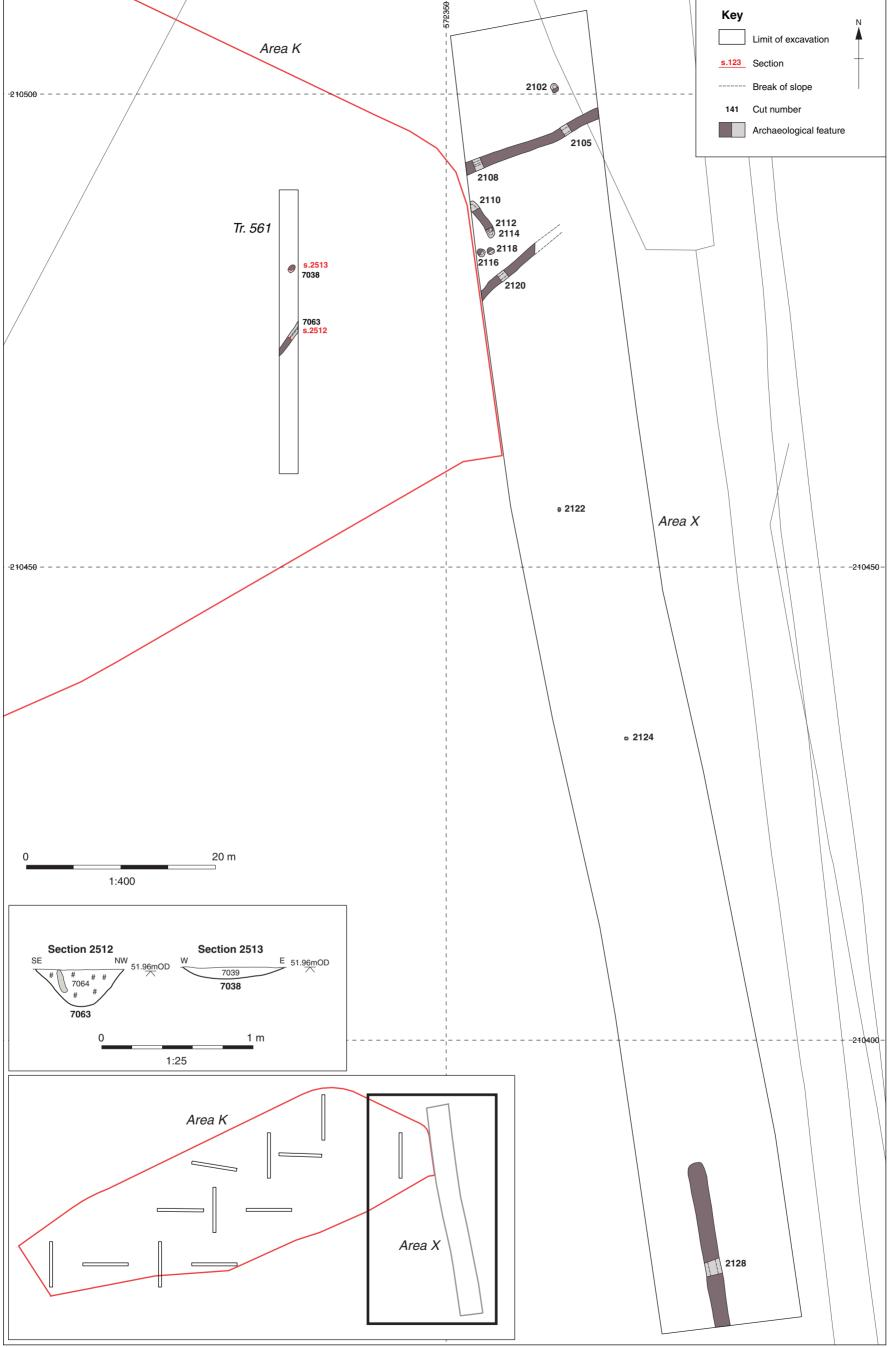


Figure 3: Plan of medieval features and in Trench 561 and Area X and selected sections



Head Office/Registered Office/ OA South

Janus House Osney Mead Oxford OX20ES

t: +44(0)1865 263800 f: +44(0)1865 793496

e:info@oxfordarchaeology.com w:http://oxfordarchaeology.com

OA North

Mill3 MoorLane LancasterLA11QD

t:+44(0)1524 541000 f:+44(0)1524 848606 e:oanorth@oxfordarchaeology.com w:http://oxfordarchaeology.com

OA East

15 Trafalgar Way Bar Hill Cambridgeshire CB23 8SQ

t:+44(0)1223 850500 e:oaeast@oxfordarchaeology.com w:http://oxfordarchaeology.com